

### Lot of Record

Kevin Cook <kevin.c.cook@multco.us>
To: RICH FAITH <RFAITHOREGON@msn.com>

Tue, Nov 19, 2019 at 3:42 PM

Hi Rich,

Thanks for talking with me today.

Here is the Lot of Record code provision...

§ 39.3070 LOT OF RECORD -EXCLUSIVE FARM USE (EFU). (A) In addition to the standards in MCC 39.3005, for the purposes of the EFU district a Lot of Record is either: (1) A parcel or lot which was not contiguous to any other parcel or lot under the same ownership on February 20, 1990, or (2) A group of contiguous parcels or lots: (a) Which were held under the same ownership on February 20, 1990; and (b) Which, individually or when considered in combination, shall be

The contiguous lots on the same side of Troutdale Road are:

1. Propid R337215 TSG Map Tax Lot 1S3E01C -01300 Alt. Acct Num R993010190 Tax Payer BAKER,ROBERT W

aggregated to comply with a minimum lot size of 19 acres, without creating any new lot line...

2. Propid R337211 TSG Map Tax Lot 1S3E01C -01100 Alt. Acct Num R993010140 Tax Payer BAKER,ROBERT W

I believe the two properties across the road were formed out of a single larger parcel through Partition Plat 2002-40 (attached) - which itself was formed out of an earlier plat: 1993-24 (also attached). So, I am looking for the ownership of the 'parent parcel' that existing of Feb. 20,

Interestingly the larger parcel may have been formed from two smaller parcels in sometime after 1980 (see attached 1980 zoning map).

I am also looking for the original subject parcel deed from 1886 - the one you referenced from Book 84, Page 311 of the deed records.

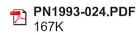
Thanks!

Kevin Cook Senior Planner Portland, OR 97233 P 503.988.0188 Pronouns: (he/him/his)

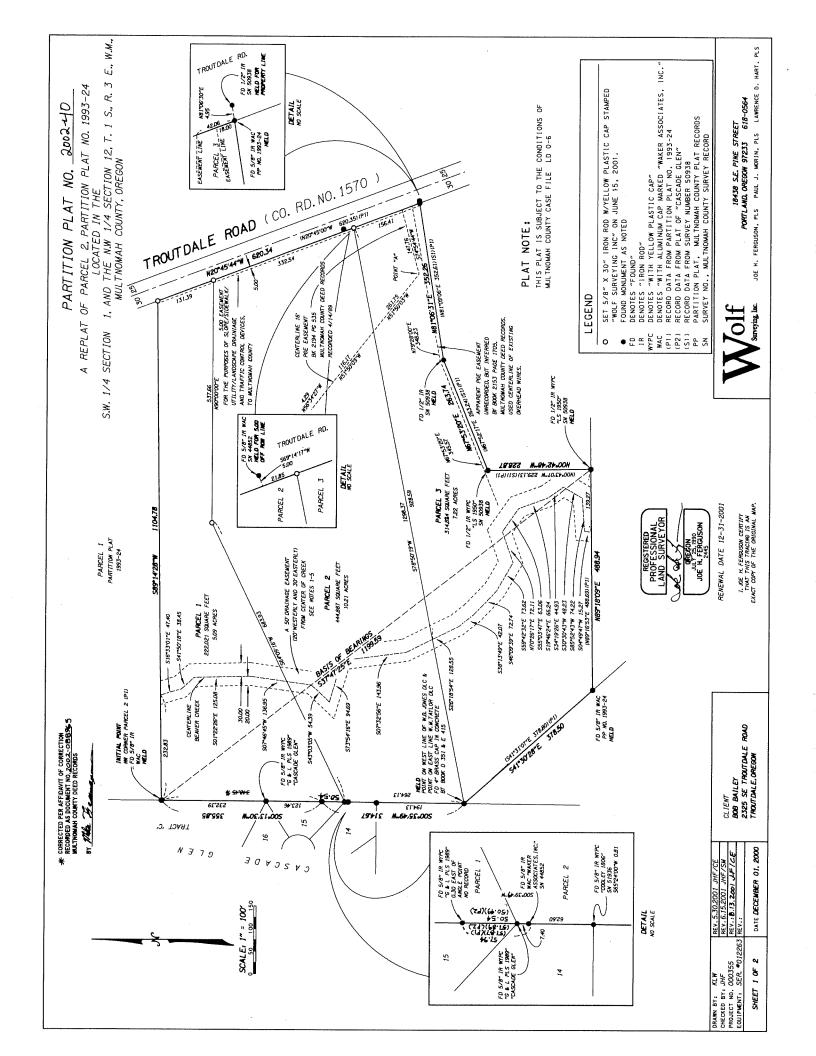


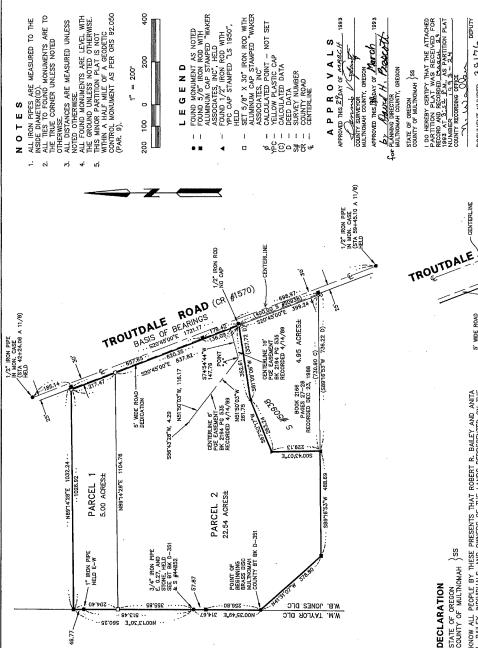
### 3 attachments





1s3e01c80-08-14szm597.pdf 272K





### DECLARATION

STATE OF OREGON SS COUNTY OF MULTNOMAH SS

KNOW ALL PEOPLE BY THESE PRESENTS THAT ROBERT R. BAILEY AND ANTA L. BAILEY, INDIVIDUALS, AND OWNERS OF THE LANDS REPRESENTED ON THE MEMOREM MAN HAND MORE PARTICULARLY DESCRIBED IN THE ACCOMANNING SURVEYOR'S CRYMICAE, HAVE COUSED THE SAME TO BE SURVEYED AND PARTICULAR SHOWN ON THE ANNEXED MAP. THERE ARE NO WATER RIGHTS APPLYTENANT TO THIS PROPERTY.

Chule ANITA L. BA ROBERT R. BAILEY

## **ACKNOWLEDGEMENT**

STATE OF OREGON SS COUNTY OF MULTNOMAH SS

THIS CERTIFIES THAT ON THIS 12 that or fleared, 1992, BEFORE ME PERSONALLY APPEARED ROBERT B. ABLEY AND MAILE, HISBAND SAV WIFE, TO ME PERSONALLY KNOWN AND WHO BEING DULY SWORN DID SAY THAT THEY ARE THE IDENTICAL PERSONS NAMED IN THE FOREGOING INSTRUMENT AND THAT THEY ARCOMMEDIES TO ME. THAT THEY ARRANDED TO ME. THAT THEY ARRANDED TO ME. THAT THEY ARRANDED TO ME. THAT THE AFFIXED

WITNESS MY HAND AND OFFICIAL SEAL THE DAY AND YEAR LAST ABOVE WRITTEN.

PETE H. STENEKGR. My Commission Expires (1/10/93...)

DETAIL (TYPICAL) NOTE: ALL TIES TO CENTERLINE ARE AT RIGHT ANGLES TO FOUND MONUMENTS,

1980 PACE G1, RECORDED MARCH 7, 1986 2085 PACE 1796 RECORDED MARCH 9, 1988 2166 PAGES 27—28, RECORDED DECEMBER 23, 19215 PAGE 1705, RECORDED MARCHER 7, 1988 2194 PAGE 535, RECORDED MARIER 14, 1989 REFERENCE DEEDS 

SITUATED IN THE SOUTHWEST QUARTER OF SECTION 1, AND THE NORTHWEST QUARTER OF SECTION 12, TOWNSHIP 1 SOUTH, RANGE 3 EAST, WILLAMETTE MERIDIAN, AND COUNTY, OREGON

1993-

<u>.</u>

PLA.

**PARTITION** 

SURVEYED: FEBRUARY 12, 1992

WAKER FUNERING STATES THE PROFESSION AND A MERING ASSOCIATES, INC. 100.5 MERING JULE 100 / EXHERING, RECON 2006 / (20)843-410

<del>2</del>00 200 = 200, 0

N A R R A T I V E

THE PURPOSE OF THIS SURVEY WAS TO PARTITION THE PROPERTY CONVEYED
TO ROBERT R. AND ANITS L. BAILEY IN BOOK 1890 PAGE 51, RECORDED
TO MARCH 7, 1886 , DEED RECORDS, SAID COUNTY, INTO TWO PARCELS
AS SHOWN IN MLITNOMAN COUNTY. LD 59-91. THE BASIS OF BERRINGS
AS SHOWN IN MLITNOMAN COUNTY. LD 59-91. THE BASIS OF BERRINGS
BURVEY NUMBER 44852 AND SHOWN HEREON AS SOUTH 20145'00" EAST.

### E G E N

- FOUND MONUMENT AS NOTED FOUND S/8" IRON ROD WITH ALLMINUM CAP STAMPED "WAKER ASSOCIATES, INC", FOUND 1/2", IRON ROD WITH TPC CAP STAMPED "LS 1950",
- PELD ST 5/8" X 30" IRON ROD WITH ASSOCIATES, INC"
  ALUMINUM CAP STAMPED "WAKER ASSOCIATES, INC"
  CACLULATED POINT NOT SET YELLOW PLASTIC CAP CALCULATED DATA
  DEED DATA
  SURVEY NUMBER
  SURVEY NUMBER
  GÜNTERLINE

THE EAST LINE WAS ESTABLISHED BY HOLDING THE FOUND CENTERLINE MON-UNENTS OF SLOT THE UTBLE ROAD AND POUND MONULKENTS ON THE WEST RIGHT—CF—WAY LINE AS PER SURVEY NUMBERS 44822 AND 50936. THE ROUND MONUMENTS ON SAID WEST REHET—CF—WAY LINE WERE ESTABLISHED AS 25.00 FEET FROM CENTERLINE. A 5.00 FOOT WIDE ROAD DEDICATION, FECORDED MARCH 9, 1988, BOOK 2028 FARE 1798, AMEST RIGHT—OF—WAY LINE 30.00 FEET FROM CENTERLINE AND WAS AMOUNTAINED ACCORDINGLY. THE FOUND MONUMENTS OF THE SOUTH AND WEST LINES WERE HELD AS PER SURVEY NUMBERS 44852 AND 50938 WHICH FIT WITHIN CO.3 FOOT. THE SOUTH LINE OF SAID 50938 WHICH FIT WITHIN CO.3 FOOT THE SOUTH WAS ESTABLISHED BY HOLDING SAID SOUTH LINE PARCELL WITH THE NORTH LINE OF SAID BOOK 1890 POKES 13, TO CONTAIN 3.00 ACRES AS REQUESTED BY THE CLIENT.

1993 1993 S Jaroh APPROVED THIS ZEDAY OF MARCE COUNTY SURVEYOR
MULTNOMAH COUNTY, OREGON APPROVED THIS JAMDAY OF \_

I, D. GARY HUTCHESON, HEREBY CERTIFY THAT I HAYE CORRECTLY SURVEYED AND MARKED WITH PROPER MONUMENTS THE LAND REPRESENTED ON THE ATTACHED PARTITION PLAT MAP, THE BONNDARY BEING DESCRIBED AS FOLLOWS.

SURVEYOR'S CERTIFICATE

SITUATED IN THE SOUTHWEST QUARTER OF SECTION 1 AND THE NORTHWEST QUARTER OF SECTION 1. TOWNSHIP IS SOUTH, RANGE 3 EAST, WILLAMETTE OREGON, AND BEING A PORTION OF THE WB. JONES DLC, MULTINOMAH COUNTY, OREGON, AND ALSO BEING DESCRIBED AS FOLLOWS.

6, Buch H. Procett.
PLANNING DIRECTOR
MULTNOMAH COUNTY, OREGON STATE OF OREGON SS COUNTY OF MULTNOMAH SS

I DO HEREBY CERTIFY THAT THE ATTACHED FOR RECEIVED FOR RECORD AND RECORDED EXACEL. 29. 11993 AT 3.52 £M., AS PARTITION PLAT OWNTH RECORDING OFFICE AT 4.53 £ 4.4

DEPUTY

DOCUMENT NUMBER 39176

CENTERLINE

ROAD

S' WIDE ROAD
DEDICATION
BK 2085 PG 1736
RECORDED 3/9/88

57

BEGINNING AT A POINT ON THE WEST LINE OF THE W.B. JONES DLC, A MULT-SURVEY RECORDS, SAID COUNTY, AND ESCREIDED IN B.T. BROKO D—531, SURVEY RECORDS, SAID COUNTY, AND RUNNING THENCE ON SAID WEST LINE FOLLOWING COUNTRES. SAID COUNTY, THENCE OF 51467 FEET; THENCE CLEANING SAID WEST LINE AND RESTANCE OF 560.25 FEET; THENCE CLEANING SAID WEST LINE AND RUNNING NORTH 891.42°E KEST A DISTANCE OF 1026.82 FEET TO THE WESTERLY RIGHT—OF—WAY LINE OF TROUDALE RECORDED MARCH 9.1986, BEED RECORDED, SAID COUNTY, THENCE SOUTH 20-45.09 FEET TO A POINT ON THE NORTH LINE OF THAT PARCEL DESCRIBED IN BOOK 2166 PAGES 27-28, RECORDED DECEMBER 23, 1988, SAID DEED RECORDS. THENCE ENAWLS OF SAID ROHT—OF—WAY LINE AD INSTANCE OF SAID ROHT—OF—WAY LINE AD INSTANCE OF SAID ROHT—OF—WAY LINE AD INSTANCE OF SAID ROHT—OF—WAY LINE ADD IN THENCE SOUTH OF SAID SAID SAID SEED RECORDS. THENCE SOUTH BOOK 2169 PAGE 21, 252.61 FEET; THENCE SOUTH BOOK 2169 PAGE 31, 252.61 FEET; THENCE SOUTH BOOK 220.217, WEST A DISTANCE OF 283.24 FEET; THENCE SOUTH COUNTS. THENCE SOUTH SOUTH COUNTS. THENCE SOUTH STORY AND SAID SOUTH LINE AND WESTERICY LINE OF SAID BOOK 1800 PAGE 51, THE FOLLOWING COURSES. SOUTH 891'6'53" WEST A DISTANCE OF 283.13 FEET TO A POINT ON RESTAND SAID NORTH AND WESTERICY LINE OF SAID BOOK 1800 PAGE 51, THE FOLLOWING COURSES. SOUTH 891'6'53" WEST A DISTANCE OF 378.80 FEET TO THE POINT OF BECINNING, CONTAINING 27.54 ACRES, WORE OR LESS.

I HEREBY CERTIFY THIS TO BE A TRUE AND EXACT. COPY OF THE ORIGINAL PARTITION PLAT.

# BASIS OF BEARINGS BEING THE CENTERLINE OF TROUTDALE ROAD (CR. #1570) AS PER S #44852

REFERENCE SURVEYS
SURVEYS: #24265, #36153, #36370, #41886,
#44852, #36989
FIELD BOOKS: H 2/126, H 2/143
BT BOOK D-351 AND COUNTY ROAD A 11/8

LD 39-91

