


Located at: www.multco.us/budget

















WARMING SHELTERS

Friendly House 1737 NW 26th Ave Portland, OR 97210

Powell Shelter 7332 SE Powell Blvd Portland, OR 97206

Swipe to find warming spaces in Multnomah County



Severe Weather Shelters

Call 2-1-1 or check multco.us/cold for the latest. Information may change.

Severe weather shelters open **Tuesday, Jan. 16, 2024**, until conditions improve. All sites ADA accessible. Pets welcome.

No one will be turned away. Call 2-1-1 for transportation help. Trimet (trimet.org/planner) allows free rides to shelters.

- 1. Ascension Church: 743 SE 76th Ave., Portland
- 2. Salvation Army: 5325 N Williams Ave., Portland
- 3. Market Street: 120 SE Market St., Portland
- 4. Cook Plaza: 19421 SE Stark St., Portland
- 5. Friendly House: 1737 NW 26th Ave., Portland
- 6. Powell Shelter: 7332 SE Powell Blvd., Portland
- 7. Freedom Foursquare Church: 660 SE 160th Ave, Portland
- 8. Multnomah County East Building: 600 NE 8th St., Gresham
- 9. State of Oregon Office Building: 800 NE Oregon St., Portland
- 10. Imago Dei: 1302 SE Ankeny St., Portland
- 11. Charles Jordan Community Center: 9009 N Foss Ave., Portland

Open 5:30 p.m. today through 7 a.m. Wednesday, Jan. 17:

12. Bud Clark Commons: 655 NW Hoyt St., Portland



Prefugios disponibles en caso de clima invernal

Llama al 2-1-1 o vista **multco.us/cold** para obtener la información más reciente. Esta información puede cambiar.

Los refugios para el clima invernal abren **martes 16 de enero del 2024**, hasta que las condiciones mejoren. Todos los sitios son accesibles para todas las personas. Las mascotas son bienvenidas.

Toda persona es bienvenida. Llama al 2-1-1 para ayuda con el transporte a un refugio. Trimet (trimet.org/planner) ofrece transporte gratis a los refugios.

- 1. Iglesia Ascensión: 743 SE 76th Ave., Portland
- 2. Salvation Army: 5325 N Williams Ave., Portland
- 3. Refugio Market Street: 120 S.E. Market St., Portland
- 4. Cook Plaza: 19421 SE Stark St., Portland
- 5. Friendly House: 1737 NW 26th Ave., Portland
- 6. Refugio Powell: 7332 SE Powell Blvd., Portland
- 7. Iglesia Freedom Foursquare: 660 SE 160th Ave. Portland
- 8. Edificio Este del Condado de Multnomah: 600 NE 8th St., Gresham
- 9. Edificio del Estado de Oregon: 800 NE Oregon St., Portland
- 10. Imago Dei: 1302 SE Ankeny St., Portland
- 11. Centro Comunitario Charles Jordan: 9009 N Foss Ave., Portland

Abren hoy a las 5:30 p.m. hasta 7 a.m. miércoles 17 de enero:

12. Bud Clark Commons: 655 NW Hoyt St., Portland

































Media Stories and Posts







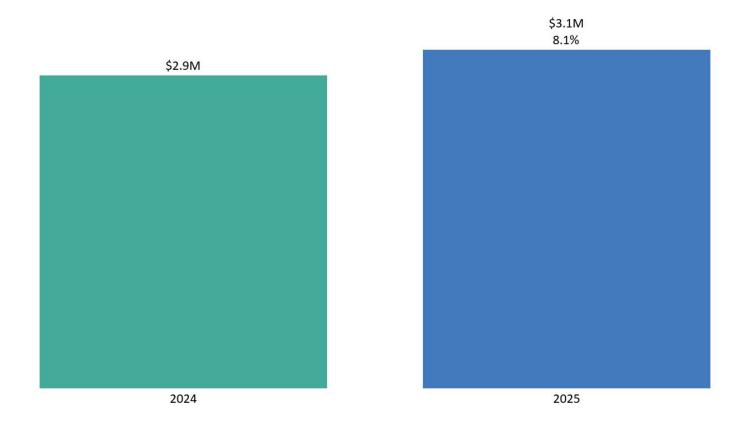






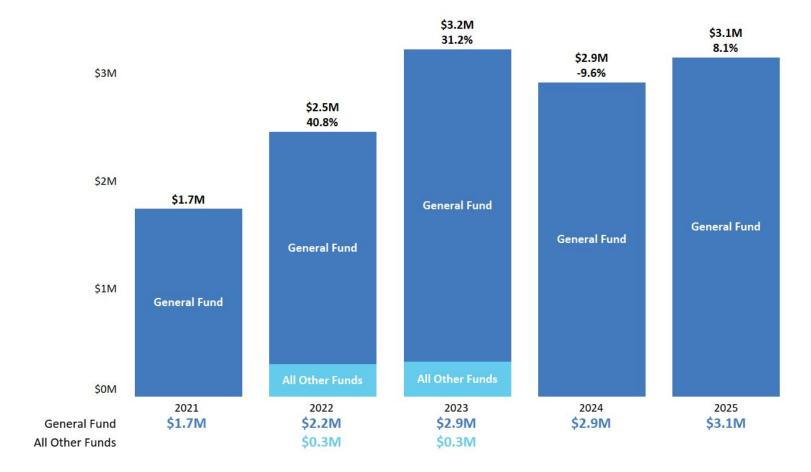
Operating Budget by Fund - \$3,144,772

General Fund



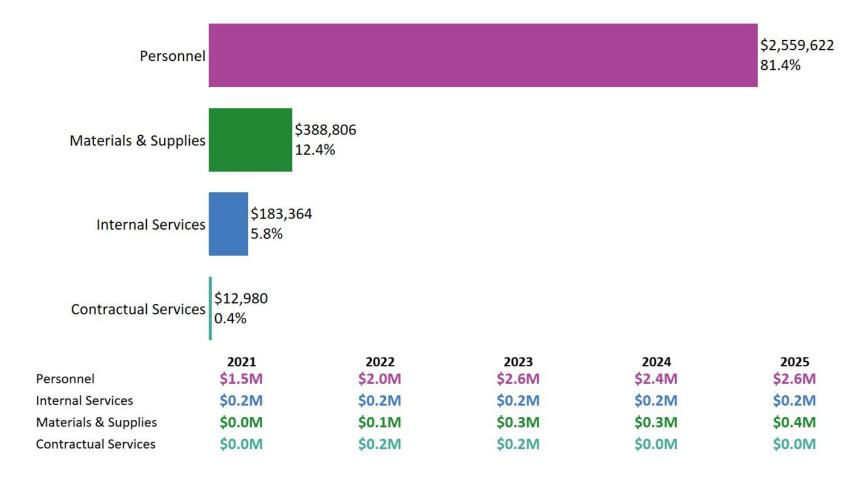


5 Year Trend of Significant Operating Funds





Operating Budget by Category - \$3,144,772





Sara Guest Chair's Office Julie Sullivan-Springhetti Director

> **Denis Theriault** Deputy Director

Jessica Morkert-Shibley Comms Coordinator

Ryan YambraComms Coordinator

Sarah Dean Comms Coordinator Alicia Mendez Bilingual Comms Coordinator

Paul Park Internal Comms Andrea Coghlan Web / Social Media Julia Comnes JOHS Coordinator Sarah Hurwitz Transportation Coordinator

Janette Quan-TorresGraphic Designer

Motoya Nakamura Photographer **Mark Baker** Videographer Jason Rutherford Videographer





















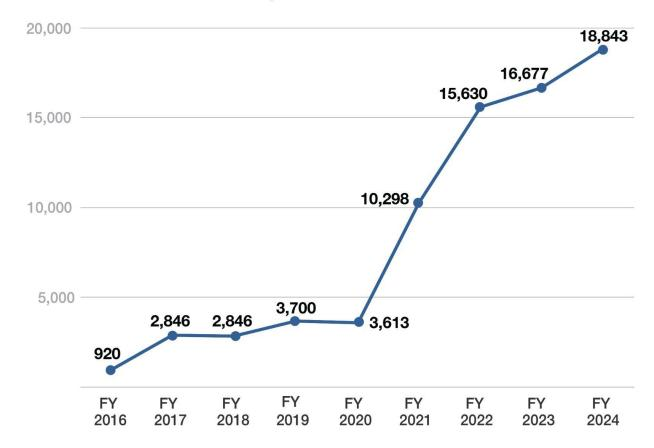






Facebook Followers

Multnomah County











Search Q

Services V

Departments >

Elected >

More V



Multnomah County

Fentanyl State of Emergency







Fentanyl State of Emergency 2024

Multnomah County • City of Portland • State of Oregon

Background

On January 30, 2024, the <u>State of Oregon</u>, <u>Multnomah County</u> and <u>City of Portland</u> each declared a 90-day state of emergency and launched a unified approach to address the fentanyl crisis in Portland's City Center. The trigovernment approach is a first-of-its-kind strategy to better coordinate City, State and County efforts for short term and long term success. As of Feb 26, there are at least 46 staff assigned either full or part time in the incident management team.

Relevant documents

Resolution to Adopt a 90-Day Emergency to Address the Fentanyl Crisis

Chair Jessica Vega Pederson's Emergency Order on Fentanyl

Gov. Tina Kotek's Emergency Order on Fentanyl

Mayor Ted Wheeler's Emergency Order on Fentanyl

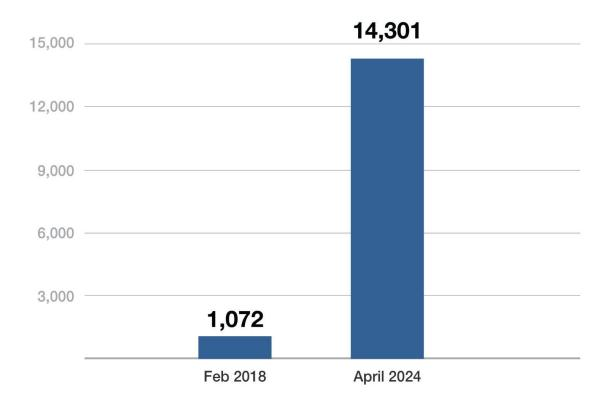






Instagram Followers

@multnomahcounty







ACCESS Shuttle ofrece opción de transporte gratuito

Hay una nueva opción de transporte del condado de Multnomah, en los vecindarios de Cully y Parkrose, que sirve como conector a los trabajos.

Featured video



ACCESS Shuttle provides free transportation option

There's a new Multnomah County transportation option in the Cully and Parkrose neighborhoods that's serving as a connector to jobs.

Featured video


































New, OTO, Backfill & Restored Offers

| Program Number & Name | FY 2025 General Fund | Total | ото | New |
|---------------------------------|-------------------------|-----------|-----|-----|
| 10007B: Public Records Software | \$300,000 | \$300,000 | X | Х |
| Total | \$300,000 | \$300,000 | | |





































Comms Structure: Peer County Comparison

| County | Population | # Employees | # Comms Classifications | # Centralized Comms Roles | % Centralized Comms Roles | # FTE |
|------------------------|------------|-------------|----------------------------|------------------------------|------------------------------|-------|
| Washington County, OR | 610,000 | 2,392 | 59 | 8 | 14% | 47.75 |
| Washington County, OR* | 610,000 | 2,392 | 22 | 8 | 36% | 22 |
| Multnomah County, OR | 795,000 | 5,600 | 31 | 14 | 45% | 31 |
| Metro, OR | 1,700,000 | 1,600 | 42 | 16 | 38% | 40.75 |
| Clackamas County, OR | 423,000 | 2,500 | 19 | 19 | 100% | 18.5 |
| Clark County, WA** | 517,000 | 1,600 | 14 | 3 | 21% | 14 |
| Johnson County, KS** | 620,000 | 1,500 | 54 | 10 | 19% | 54 |

^{*}Totals not including classification Program Communications & Education Specialist

Design the Future Communications Assessment | 29



^{**}Peer counties outside of Oregon used in previous Washington County assessment efforts due to similar demographics.

